


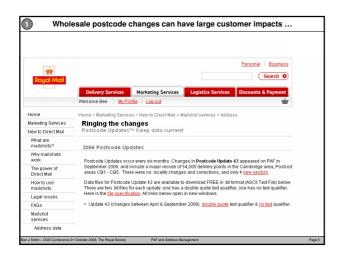
2 examples of how I have been affected by address changes recently

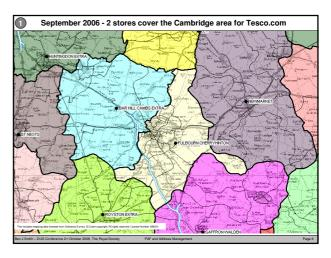
Bin 1 Smith - DUG Conference 2** Coober 2008. The Royal Society

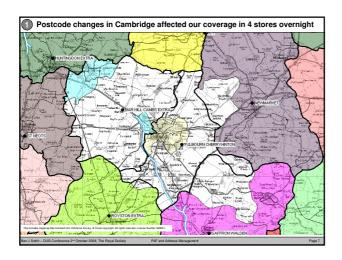
PAF and Address Management

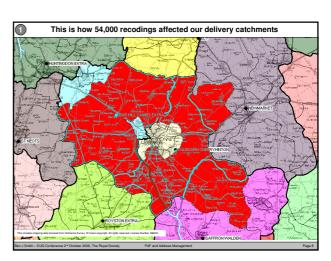
Figg. 3

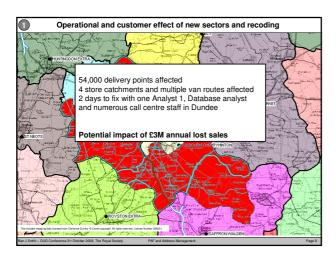


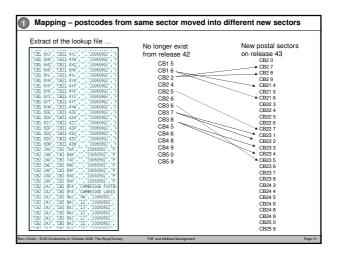





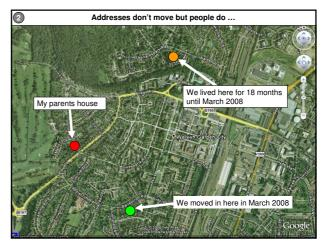




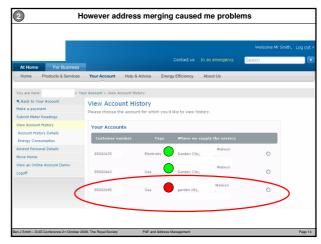




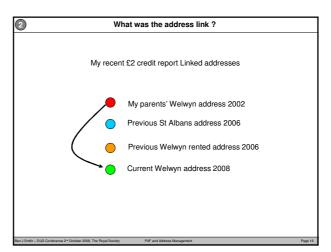








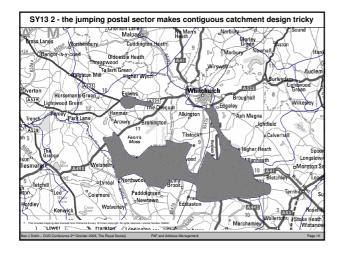












ACCURACY We need to know with accuracy where people live and if houses are businesses or residential addresses MULTI-OCCUPANCY and MIGRATION We need to know if there are 1 or 1000 people behind a delivery point and we need to track populations frequently MODERN UPDATE METHODS We need quicker more dynamic methods of updating e.g. FTP A DEFINITIVE NATIONAL ADDRESS FILE We need one source that everyone is happy with e.g. something like the ill-fated National Spatial Address Infrastructure PAF Advisory Board To faithfully represent wishes of users and VARs ADDRESS Strategy Subgroup Needed to provide direction and advice for census 2011 FREE OUR DATA ... Files like PAF should be maintained for the public good and its use encouraged. It is data that should ultimately be free in its standard form

What do we need going forward?